#### Virginia Soil and Water Conservation Board Tuesday, May 23, 2017 Old Dominion Electric Cooperative Glen Allen, Virginia

#### TIME AND PLACE

The meeting of the Virginia Soil and Water Conservation Board convened at 9:32 a.m. on Tuesday, May 23, 2017 at the Old Dominion Electric Cooperative in Glen Allen, Virginia.

#### **MEMBERS PRESENT**

Daphne W. Jamison, Chair Richard A. Street, Vice Chair Gray Coyner Jerry Ingle Janette Kennedy Stephen Lohr Barry L. Marten Cindy Smith Clyde E. Cristman, DCR, Ex Officio David Kriz for John A. Bricker, NRCS, Ex Officio Dr. Bobby Grisso, Virginia Cooperative Extension, Invitee

#### **MEMBERS ABSENT**

C. Frank Brickhouse, Jr.

#### DCR STAFF PRESENT

Rochelle Altholz, Deputy Director of Administration and Finance David C. Dowling, Deputy Director of Soil and Water and Dam Safety and Floodplain Management Michael Fletcher, Board and Constituent Services Liaison Darryl Glover, Director, Division of Soil and Water Conservation Wendy Howard Cooper, Business and Administration Manager Mark Killgore, Region 2 Dam Safety Engineer James Martin, Conservation Data Specialist Stephane Martin, Soil and Water Conservation District Liaison Lisa McGee, Director of Policy and Planning Gary Moore, Agricultural Incentives Program Manager Amanda Pennington, District Engineering Services Manager Eric Surratt, Internal Auditor Scott Thomas, Region 3 Dam Safety Engineer Amy Walker, Conservation District Coordinator Christine Watlington, Senior Policy and Planning Analyst Matthew Gooch, Office of the Attorney General

#### **OTHERS PRESENT**

Suzanne Brown, Loudoun Soil and Water Conservation District Everett Chadbourne, Timberlake Watershed Improvement District Ann Jennings, Chesapeake Bay Commission Katie Frazier, Virginia Agribusiness Council Martha Moore, Virginia Farm Bureau Federation George Myrick, Timberlake Watershed Improvement District George Schrader, Timberlake Watershed Improvement District Greg Wichelns, Culpeper Soil and Water Conservation District

#### CALL TO ORDER AND INTRODUCTIONS

Chairman Jamison called the meeting to order at 9:32 a.m. She added an agenda item for a discussion of the FY 2017 Self-Assessment Questionnaire under New Business. She then called for introductions.

#### **APPROVAL OF MINUTES FROM APRIL 20, 2017**

Mr. Dowling presented a proposed amendment to the Draft minutes from April 20, 2017. Under the topic "Initiation of a Study of the Appropriateness of Dam Overtopping Protection Product(s) for Use in Compliance with the Virginia Dam Safety Act and Regulations, the following edit (insertion of the underlined language) was recommended to the motion made by Mr. Coyner:

The Board directs the Department to establish a Consulting Committee in accordance with § 4VAC50-20-210 (Virginia Administrative Code) to conduct a study that shall include but not be limited to evaluating the use of HydroTurf<sup>™</sup> [*synthetic turf with a cementitious infill*] in the Commonwealth of Virginia for dam overtopping protection particularly in situations where it is being recommended in order to meet required spillway design flood requirements. Such study shall investigate, at a minimum, whether the product is protective of public safety, durable, and reliable, and if found to be so, under what conditions and engineering protocols it might be properly utilized in the Commonwealth. Such procedures and criteria for use must be proven to be current, sound engineering practices.

Mr. Lohr moved that the minutes of the April 20, 2017 meeting of the Virginia Soil and Water Conservation Board be approved as amended. Mr. Street seconded and the motion carried.

#### DIRECTOR'S REPORT – Clyde E. Cristman, DCR Director

Director Cristman reported that two legislative study committees related to activities of the Board met the preceding week. The first study is looking at the stabilization of the Water Quality Improvement Fund. The second study is considering Resource Management Plan implementation. Mr. Street represents the Board on both committees. The next set of meetings are June 13, 2017 in Richmond.

Director Cristman also noted that DCR is monitoring news regarding the President's budget. The Governor and his Administration are continuing to work with the Congressional Delegation. Substantial changes likely will occur before a final budget agreement is reached.

#### AUDIT SUBCOMMITTEE REPORT – Richard Street, Subcommittee Chair

Mr. Street reported that the Audit Subcommittee met that morning to review the charge given to the Subcommittee and to receive information regarding the audits of the three districts with significant

findings or repeat comments. Those three districts will be asked to attend the next meeting of the Subcommittee on Tuesday, June 27, 2017 at the Department of Forestry in Charlottesville.

Minutes of the Subcommittee meetings will be included as part of the report to the full Board.

#### TIMBERLAKE WATERSHED IMPROVEMENT DISTRICT REFERENDUM – David Dowling, Stephanie Martin

Mr. Dowling advised that the Timberlake Watershed Improvement District (WID) had come before the Board to request authorization to incur indebtedness in the form of a loan not more than \$550,000 for the purposes of dredging Lake Timberlake. The Board's authority is outlined in the Code of Virginia.

§10.1-630 Type of indebtedness incurred or bonds issued.

The type of indebtedness incurred or bonds issued shall be that adopted by the governing body of the watershed improvement district and approved by the Soil and Water Conservation Board.

Ms. Martin directed members to the correspondence from the Robert E. Lee Soil and Water Conservation District to the Board. She then introduced Mr. Schrader from the Timberlake WID for the purposes of making a presentation to the Board.

Mr. Schrader gave an overview of the Timberlake WID Dredging Project.

- Estimated costs are not to exceed \$550,000
- Sediment to be removed 17,986 cubic yards
- Stakeholders
  - Landowners
  - WID Advisory Committee (Landowners)
  - o Robert E. Lee SWCD
  - Campbell County Officials
  - Virginia Soil and Water Conservation Board

The dredging project began in late 2016 and is expected to be completed by October, 2018.

The project criteria are:

- Stakeholders buy-in
- Cost
- Impacts
  - o Environmental
  - Landowners
  - Infrastructure
- Construction accessibility
- Sediment transfer from lake to disposal site
- Sediment disposal management and location
- Water return from the disposal site to lake
- Project time

Proposals are being solicited from dredging companies.

The WID is looking at the following terms for financing the loan:

- Loan financing terms (local banks competing)
  - Principal amount to not exceed \$550,000
  - Estimated interest rate 5%
  - Term 15 years
  - Annual payments \$49,000

The WID is looking at the following mechanism for loan repayment.

- WID Tax collected through Campbell County
- Total Real Estate Assessed Values \$33MM
  - Annual Tax Revenue \$171,600 (.52/100)
  - Rate of \$0.15/\$100 Real Estate Assessed Value
  - Additional Annual WID Tax Revenue \$49,500
  - o Term 15 Years

The WID envisions the following measures to prevent sediment from reentering the lake.

- Periodic remedial dredging
- Forebays upstream
- Sediment traps inside the inlet tributaries
- Work with VDOT to resolve erosion problem, on-going sediment entering Buffalo Creek cove from VDOT 460 Timberlake Road Interchange design
- Work with Grant committee to apply for funds to partner with upstream property owners

Mr. Schrader noted that the lake is owned by the Timberlake Homeowner's Association (HOA). There are about 200 properties around the lake. The HOA has partnered with the WID and the SWCD. The referendum will go before the homeowners.

#### **BOARD ACTION**

Ms. Kennedy moved that the Virginia Soil and Water Conservation Board approve the request from the Robert E. Lee Soil and Water Conservation District and the Trustees of the Lake Timberlake WID to incur indebtedness in the form of a bank loan in an amount not to exceed \$550,000 with a term of 15 years and an interest rate not to exceed 8 percent. Mr. Coyner seconded and the motion carried.

#### **DAM SAFETY AND FLOODPLAIN MANAGEMENT DIVISION REPORT** – David C. Dowling

#### Division Update; Introduction of New Engineers

Mr. Dowling gave the report for the Division of Dam Safety and Floodplain Management.

#### New Dam Safety Regional Engineers Hired for Region 2 and Region 3

Today I welcome two new Regional Dam Safety Engineers before the Board. At the March meeting, I shared information regarding Mr. Mark Killgore with you, our new Region 2 engineer. Mark, who joined the Department on February 27<sup>th</sup>, was not able to join us at the March meeting but he has been able to join us today. Mr. Mark Killgore's bio is presented below.

Mark Killgore, P.E., D.WRE, F. ASCE joined Virginia's Department of Conservation and Recreation as the Region 2 Dam Safety Engineer on February 27<sup>th</sup>. Previously he served the American Society of Civil Engineers (ASCE) for five years as the staff director responsible for the Society's strategic educational and licensure initiative "Raise the Bar" advancing educational requirements for licensed practice as a Professional Engineer.

Prior to joining ASCE, Killgore spent three years at Puget Sound Energy in Washington as a hydro manager, where he oversaw such functions as major capital project development related to dam safety, water management, energy production studies, and strategic planning. Mark spent nearly 30 years as a consulting engineer (including flood studies, dam break studies and hydraulic and hydrologic design) and worked for the U.S. Corps of Engineers in hydrology and hydraulics. Mark taught water resources engineering and fluid mechanics laboratory as adjunct faculty at Seattle University. Mark received both a Bachelor of Civil Engineering and Bachelor of Arts in Spanish from Seattle University and a Master of Science in Civil Engineering specializing in water resources and environmental engineering from the University of Washington. He is a licensed Professional Engineer (civil) in the State of Washington and is a Founding Diplomat of AAWRE. He authored the ASCE Publication NAFTA Handbook for Water Resources Managers and Engineers and is also a Research Fellow specializing in transboundary water issues at the University of Texas at Austin.

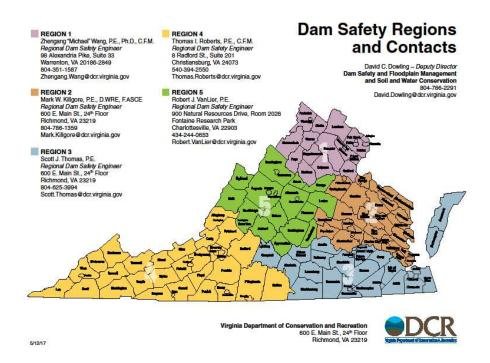
Mark's past volunteer experience with ASCE includes service as the President of the Seattle Section, Governing Board of the Environmental and Water Resources Institute (EWRI), Vice Chair of the International Activities Committee, EWRI Congress Chair last year, and service on many other local and national committees. He has also been active in water resources and hydroelectric engineering association including AWRA, ASDSO, chairing the Waterpower Conference, and currently serves on the board of the Hydro Research Foundation. He also active in Project Amigo, a project founded by Rotary to promote education in the state of Colima, Mexico.

Also with us today is Mr. Scott Thomas who began with the Department on May 10<sup>th</sup> as our new Region 3 engineer.

Scott J. Thomas, P.E. joined Virginia's Department of Conservation and Recreation as the Region 3 Dam Safety Engineer on May 10<sup>th</sup>. Scott has nearly 30 years of work experience in civil engineering and water resources, with nearly 12 years of private sector and over 17 years of public sector experience. He was born and raised in coal and steel mill territory in West Central Pennsylvania (Johnstown). Johnstown is famous for its dam breaks and floods of 1889, 1936, and 1977. He moved to Virginia in 1995. Scott is a 1988 graduate of the University of Pittsburgh at Johnstown with a B.S. in Civil Engineering Technology. He is a registered professional engineer in the Commonwealths of Virginia and Pennsylvania. Scott's experience includes working with mining permit related projects in Pennsylvania and West Virginia and off-site utility work for several cogeneration power plants in Pennsylvania. Early in his career, he specialized in NPDES related erosion and sediment control work. While in the public sector, he became well-versed in municipal planning and engineering including program administration, plan review, compliance inspection, and enforcement for state/local NPS programs including CBPA, VESCP, VSMP, VPDES construction general permit, and MS4 programs. He has expertise in urban stormwater management, low impact development, stream restoration, and watershed management planning.

He lives in Williamsburg with his wife Judith. They have four boys all out of school and one granddaughter Maya and their dog Willow.

I am very pleased that we have been able to add both of these talented and experienced engineers to our dam safety team and am looking forward to their advancing the program further as we benefit from their professional experience and ideas.



#### Dam Safety Program Overview

At the last meeting, the Board asked DCR to provide a timeline outlining the ability to list all dams in the inventory and how that process could be accelerated.

At that meeting, we noted that out of the 3,550 dams that are in the DCR inventory, 1,973 were currently regulated. We also noted that DCR staff was not pursuing the location of additional dams until such time that the current inventory could be properly assessed. We further noted in a legal sense that, regardless of the DCR inventory, the responsibility for the dam is with the owner.

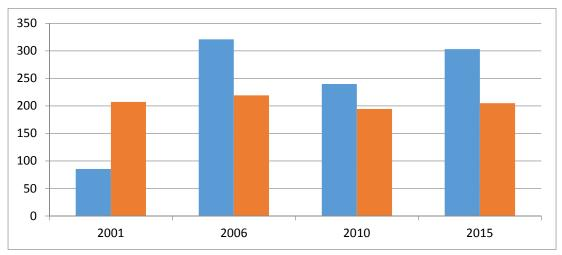
To take it a step further, all of the 3,550 dams noted are in DCR's inventory of dams although the level of information for each and their regulatory status varies from dam to dam. A number of these are lawfully exempt from regulation by our program. Our new database that you will be hearing about shortly will provide additional tools to capture and display information regarding our inventory.

The real question, is what would it take to more effectively update and regulate this inventory. That question merits a deeper discussion than time allows for today, but I can provide some initial insight into the matter. First, I must indicate that Virginia does have a sound program when measured against other states. The following table assesses DCR's program against the national average.

2010								
				EAP &		EDUCATION/	PUBLIC	WEIGHTED
STATE	LEGISLATION	INSPECTION	ENFORCEMENT	RESPONSE	PERMITTING	TRAINING	RELATIONS	%
National								
Average	86%	78%	92%	75%	76%	75%	30%	79%
Virginia	94%	97%	100%	100%	94%	89%	92%	96%

Although DCR's Dam Safety Program today is in much better shape programmatically, fiscally, and staffing wise than in past years, that does not say that there is not room for growth to better deliver our services.

A 2011 Association of State Dam Safety Officials (ASDSO) peer review of the DCR Dam Safety Program found that the program was "dramatically under staffed and underfunded".

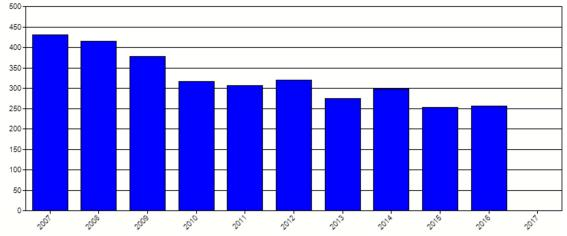


#### State Regulated Dams per FTE (blue bar) & National Average (red bar) [2016 Report]

For discussion purposes: 3,550 dams are in the DCR inventory 1,974 of these are currently regulated Estimate 2,500 (an additional 526) are in need of regulation (could be higher)

Although the national average appears to be around 200 dams per FTE, using the national recommendation of 250-400 dams **per engineer** for state staff levels from the Association of State Dam Safety Officials, it is estimated for 2,500 dams, that a minimum of six to ten regional engineers plus support personnel are required for an effective dam safety program.

Number of dams with Regular Operation and Maintenance (O&M) Certificates



273 are currently under a Regular O&M Certificate.

At the end of the day, what we are seeking to accomplish is to move all known regulated dams to regular certificates.

#### Virginia Dam Safety, Flood Prevention and Protection Assistance Fund (DSFPPAF)

At the Virginia Soil and Water Conservation Board (Board) meeting on Wednesday, December 7, 2016, the Department reported that it was conducting a substantial update to the Dam Safety, Flood Prevention and Protection Assistance Fund (DSFPPAF) grants program.

It was noted that the Division had been working to revamp the grant program manual including application and administrative processes. This included adding more structure and fiscal accountability to the grant process and to address significant internal audit issues.

As part of the grant clean-up process, staff recommended that older grants (pre-2015) be closed and that money be returned to the fund for future use. It was anticipated that there could be as much as \$800,000 in additional funds that could become available to be added to future grant rounds. It was also recommended that a blanket extension be offered for those awarded 2015 grants.

The Board approved the offering of a blanket extension until May 1, 2017 to all of the remaining recipients of 2015 Dam Safety, Flood Prevention and Protection Assistance Fund grants. After such time, no additional extensions were to be granted and any outstanding grants were to be cancelled and the funds were to be de-obligated. For older grant rounds, where there had been no activity or extensions requested or approved, the Board approved that funds from all such projects be de-obligated. Remaining funds from closed out projects were also to be de-obligated.

Following that meeting, in accordance with Board direction, DCR notified grant holders of pre-2015 grants that their funds were subject to rescission and provided a period of time to submit for reimbursement. Additionally, DCR notified 2015 grant holders that their funds were automatically extended until May 1, 2017.

<u>Current grant status</u> includes the following:

Since 2011, DCR has awarded \$5,523,398 and reimbursed \$3,974,516.40 to dam owners.

• \$910,167.30 has been or will be deobligated from unspent and completed projects.

0	GY 2011	\$167,444.28
0	GY 2012	\$318,080.52
0	GY 2013	\$125,010.00
0	GY 2014	\$179,332.94
0	GY 2015	\$137,417.00

• \$294,003.00 of grants awarded are pending finalization.

0	GY 2011	\$ 12,000.00
0	GY 2012	\$ 62.250.00
0	GY 2013	\$ 8,350.00
0	GY 2014	\$ 73 <i>,</i> 986.00
0	GY 2015	\$137,417.00

• During FY 2017, \$344,711.30 of unspent grant funds from a single completed project was returned to the state for mandatory budget reductions.

#### New Grant Round

Regarding the FY 2017 grant issuance:

February 15, 2017 - Funding announcement release; \$1.2 M available March 31, 2017 - Application deadline May 23, 2017 - Funding recommendations to the Board for approval

The 2017 grant round yielded the following and will before you today for approval:

- Total Number of Applications Received: 87
- Total Amount Requested from the Fund: \$1,640,574.21
- Total Recommend for Award: \$1,154,302.24
- Difference Requested but not Awarded: \$486,271.97

Under Item G of the Agenda, Ms. Wendy Howard Cooper our Business and Administration Manager for Dam Safety and Floodplain Management and Soil and Water Conservation Divisions will present the grant round results to the Board for consideration.

#### Program Priorities and Dam Safety Database Development

As I noted in my March briefing to the Board, one of our focuses this year, has been on beginning a multi-year Dam Safety Database/ Information System development effort.

In early 2016, we began discussions of the development of a new DCR Dam Safety Data Information System. With the leadership of the Soil and Water Conservation Division's data management group, by September, this had turned into a thorough list of database requirements. Through October and November, a proposal and Statement of Requirements (SOR) was refined and in December a Statement of Work (SOW) was released and a Contingent Labor Contract through Computer Aid, Inc. was awarded to WorldView Solutions Inc. On January 26, 2017, a project kick-off meeting was held and on February 28, 2017, the first product designs were reviewed by the DCR project team. The project remains on schedule with a Phase 1 completion date of August 7, 2017. Paralleling this effort, is an ongoing cleanup of the data in our current system for migration to the new system.

Under Item H of the Agenda, Mr. James Martin, a Conservation Data Specialist in our Soil and Water Conservation Division who is leading our application development efforts, will provide a presentation on the development of our new Dam Safety Information System.

#### Approval of Grants from the Dam Safety, Flood Prevention and Protection Assistance Fund

Total Number of Applications Received	87
Total All Project Costs per Applicant	3,329,348.51
Total Amount Requested from the Fund	1,640,574.21
Total Funding Available from the Fund	1,200,000.00
Total Requests Exceeding Available Funds	(440,574.21)
Total Denied Projects	(403,523.70)
Projects Awarded but at Decreased Amount	(82.748.27)
Total Funding Available from the Fund	1,200,000.00
Total Recommended for Award	(1,154,203.24)
Total Funds Not Awarded and Remaining Available	45,697.76

Ms. Howard Cooper reviewed the 2017 Grant Round Summary.

Ms. Howard Cooper noted that there were multiple levels of review on the projects. The process is very detailed and each application is evaluated by a Regional Dam Safety engineer utilizing a set of standardized scoring criteria. The DCR central office provides a secondary review.

A list of the approved applications is included as Attachment A.

Ms. Howard Cooper also reviewed the 2017 General Assembly Appropriations to specified localities which will be managed and distributed through the Dam Safety, Flood Prevention and Protection Assistance Fund.

Dam Name	<u>County</u>	Project Type	Funding Recommendation
Hearthstone Lake Dam	Augusta County	Dam Rehabilitation	633,100.00
Lake Pelham Dam	Culpeper County	Dam Rehabilitation	2,942,490.00
Mountain Run Dam	Culpeper County	Dam Rehabilitation	3,575,590.00

#### **BOARD ACTION**

Mr. Lohr moved the following:

In accordance with its responsibilities pursuant to §10.1-603.16 et seq. (Article 1.2) of the Code of Virginia, the Virginia Soil and Water Conservation Board (Board) approves the projects for funding from the Dam Safety, Flood Prevention and Protection Assistance Fund (DSFPPAF) (Fund) in the amounts specified in the attached spreadsheet. The Department received 87 applications requesting \$1,640,574.21 from the Fund, however only \$1.2M was available for award. Fourteen applications totaling \$403,523.65 were denied due to ineligibility or insufficient documentation. Seventy-three applications totaling \$1,154,302.24 are being advanced for approval by the Board. In addition to other terms and conditions as specified in the 2017 DSFPPAF Grant Manual, the Grant Agreement, and as will be determined by the Virginia Resources Authority (VRA), this approval is conditioned upon the following:

- 1. All grants are made on a reimbursement basis and will be governed by a Grant Agreement developed in consultation with the Virginia Resources Authority. All applicants will be given a period of 90 days to enter into a Grant Agreement following the Agreement being sent. The Department of Conservation and Recreation (Department) is authorized to further extend this date in its discretion and following consultation with VRA.
- 2. All grant agreements will require that projects be completed within 12 months of the date of execution of the Agreement. Upon receipt of a written request for a project extension with a specified completion date by the Grantee to the Department with a copy to VRA, the Department is authorized to consider such request and may amend the terms of the Agreement and allow a specified extension upon the Department's and the Authority's written approval. Extension requests must be received by the Department not later than 90 days prior to the expiration of the original agreement or grant funds are subject to rescission at the Department's discretion. No extensions shall exceed an additional year without specific Board approval.
- 3. In the event that any of the above applicants fail to execute a Grant Agreement with VRA within 90 days of such an Agreement being sent to the applicant, the Department, in consultation with VRA, is authorized to rescind those grant funds and allocate in subsequent grant rounds. *Any funds unawarded may be returned to the grant fund*.
- 4. Special Grant Funds in the amount of \$633,100 for Hearthstone Lake Dam in Augusta County and \$2,942,490 for Lake Pelham and Mountain Run Dams in Culpeper County will be disbursed

by VRA after the funds are received by the Department and transferred to VRA pursuant to Item 364 I.1. of Chapter 836 of the 2017 Virginia Acts of Assembly (2017 Appropriations Act), and other Agreement terms have been satisfied.

The Department is authorized to communicate this approval to the Virginia Resources Authority (VRA) so that VRA's review of applications may proceed. The Department is also authorized to take any action necessary to proceed with the closing and administration of grants subsequent to VRA's approval of the application.

Mr. Street recommended that the motion be amended (as shown above) to clarify that unawarded funds may be returned to the grant fund.

Mr. Lohr accepted the friendly amendment and the amendment was approved.

Mr. Coyner seconded the motion and the motion was approved as amended.

#### Presentation on Dam Safety Database - James Martin

Mr. Martin gave an overview of the ongoing development of the new Dam Safety Database. A copy of his presentation is included as Attachment B.

#### SOIL AND WATER CONSERVATION DIVISION REPORT

Mr. Dowling noted that, while a number of the Board members additionally serve a District, they do have slightly different responsibilities to this Board. He noted that have farming and/or District experience is a great asset to the Board and helps strengthen the Board's bond with the Districts, but that the responsibilities as members of this Board vary from those of a District Director. He encouraged Board members to please remember that their statewide responsibility is to oversee Districts and to employ their statewide fiduciary responsibilities in properly protecting the Commonwealth's funding and protecting the Department's bonding of the Districts by putting procedures in place that greatly, but reasonably, reduce the chances for fraud, loss, and other fiscal problems.

Mr. Dowling also reminded the Board regarding the appropriate protocols regarding member e-mails and noted that communications should be routed through Mr. Fletcher.

# Approval of Board Policy on Soil and Water Conservation District Administration and Operations Funding Allocations for Fiscal Year 2018

Mr. Dowling reminded the Board that initial discussions regarding the *Policy on Soil and Water Conservation District Administration and Operations Funding Allocations for Fiscal Year 2018* began at the December 2018 meeting. Drafts were presented at the March and April meetings and the document before the Board is for final approval. Mr. Dowling reviewed several minor technical updates with the Board as outlined in the May 20<sup>th</sup> version of the document.

#### **BOARD ACTION**

Mr. Lohr moved and Mr. Coyner seconded that the *Policy on Soil and Water Conservation District Administration and Operations Funding Allocations for Fiscal Year 2018* be approved as submitted by staff. Motion carried unanimously.

#### Approval of Administration and Operations Contract and Deliverables

Mr. Dowling reviewed the May 20<sup>th</sup> version of the Administration and Operations Contract and Deliverables.

#### **BOARD ACTION**

Mr. Coyner moved that the Board approve the Administration and Operations Contract and Deliverables as presented by staff. Mr. Lohr seconded and the motion carried.

# Approval of Board Policy and Procedures on Soil and Water Conservation District Cost-Share and Technical Assistance Funding Allocations (Fiscal Year 2018)

Mr. Dowling reviewed the Board Policy and Procedures on Soil and Water Conservation District Cost-Share and Technical Assistance Funding Allocations for Fiscal Year 2018. He noted that the version before the Board was the May 9<sup>th</sup> version provided to members by mail. Mr. Dowling noted that the numbers were updated to reflect the acreage misalignment that was noted to the Board at their April meeting.

#### **BOARD ACTION**

Mr. Street moved that the Board approve the Board Policy on Procedures on Soil and Water Conservation District Cost-Share and Technical Assistance Funding Allocations for Fiscal Year 2018. Mr. Lohr seconded and the motion carried unanimously.

#### Approval of Cost-Share and Technical Assistance Contract and Deliverables

Mr. Dowling reviewed the Cost-Share and Technical Assistance Contract and Deliverables and noted that this was the May 9<sup>th</sup> version sent to the Board.

#### **BOARD ACTION**

Mr. Coyner moved that the Board approve the Cost-Share and Technical Assistance Contract and Deliverables as presented by staff. Ms. Kennedy seconded and the motion carried.

#### Approval of Desktop Procedures for District Fiscal Operations

Mr. Dowling referred members to the May 20<sup>th</sup> version of the Desktop Procedures for District Fiscal Operations. He noted that changes had been made to address Board comments from the April meeting.

#### **BOARD ACTION**

Ms. Kennedy moved that the Board approve the Desktop Procedures for District Fiscal Operations as presented by Mr. Dowling. Mr. Lohr seconded and the motion carried.

#### Division Update – Darryl Glover

Mr. Glover gave the following written report.

Madam Chairwoman, members of the Virginia Soil and Water Conservation Board, please accept this Soil and Water Conservation Division Report.

#### Stakeholder Groups

Development work on the BMP Verification application is nearly completed. Scoping work on both the financial database and nutrient management database upgrades are also close to completion. The next phase for these two applications will be development.

#### **Nutrient Management**

On May 10<sup>th</sup>, Dr. Wade Thomason, professor and grain extension specialist at Virginia Tech, presented to the Nutrient Management Leadership Team during a webinar about how Virginia Tech developed a system to estimate crop yields by the soils contained in the field called the Virginia Agronomic Land Use Evaluation System (VALUES). Nutrient management plans are developed using crop yields specific to each field of the farm. However, when a farmer does not have yield records, the VALUES system can be used to establish crop yields of the fields, so a plan can still be developed. This system was originally developed in 1992 and then updated in 2006. There have been some questions asked of DCR in recent months as to the relevance of VALUES in today's agriculture with the advancement of higher yielding seed. Dr. Thomason presented several scenarios based on research and field studies which validated that overall, VALUES is still a dependable system to estimate potential yields. However, he also stated that DCR needs to increase efforts to obtain farmer yield records with which to develop nutrient management plans using those records. As part of the process of verifying nutrient management plans, DCR is working with farmers to keep better written records, including yields.

#### **Shoreline Erosion Advisory Service**

DCR staff recently met with Virginia Institute of Marine Science (VIMS) staff from the Center for Coastal Resource Management (CCRM) in Gloucester Point. CCRM staff demonstrated their online suite of coastal management decision tools (<u>http://ccrm.vims.edu/ccrmp</u>). These include decision trees for undefended and defended shorelines, GIS data and interactive maps, shoreline inventory maps, shoreline assessment maps, and shoreline best management practices training modules. DCR Shoreline Erosion Advisory Service (SEAS) staff will evaluate these new online tools, along with other resources, in evaluating eroding shorelines and providing advisory assistance to waterfront property owners and provide suggestions to CCRM staff on improvements.

Bruce Pfirrmann has been selected for the Shoreline Erosion Advisory Service (SEAS) internship. This graduate student intern will begin working in early August. As previously reported, Bruce will be located in the Department's Tappahannock Office, under the daily supervision of SEAS Shoreline Engineer, Mike Vanlandingham. He will work with the Virginia Institute of Marine Science, Virginia Marine Resources Commission, and the Virginia Department of Environmental Quality, on the Chesapeake Bay Watershed Implementation Plan project to field verify and prepare data pollution reduction credits for shoreline stabilization projects that were installed over a number of prior years, for submission to the

Environmental Protection Agency Chesapeake Bay Program. Virginia Sea Grant is funding this internship via its inaugural 2017 Commonwealth Coastal and Marine Policy Fellowship.

#### District Director Resignations and Appointments – Stephanie Martin

Ms. Martin presented the District Director Resignations and Appointments.

#### Lake Country

Resignation of Samuel D. Piercy, Jr. due to his death, Mecklenburg County, effective April 2017, elected director position (term of office expires 1/1/20).

Appointment of Mark B. Warren, Mecklenburg County, to fill the unexpired term of Samuel D. Piercy, (term of office to begin upon qualifying\* through 1/1/20).

#### Prince William

Resignation of Sandra McLean, Prince William County, effective May 4, 2017, elected director position (term of office expires 1/1/20).

Appointment of Stephanie Cornnell, Prince William County, to fill the unexpired term of Sandra McLean (term of office to begin upon qualifying\* through 1/1/20).

\*Note: To qualify, an appointed Director shall complete and file the Oath of Office prior to assuming the title and responsibilities of District Director. An appointed Director may not act in the office or function before taking the Oath.

#### **BOARD ACTION**

Mr. Lohr moved that the Board approve the District Director Resignations and Appointments as presented by staff. Mr. Street seconded and the motion carried.

District Engineering Services Update – Amanda Pennington

Ms. Pennington gave an update regarding District Engineering Services.

DCR has been working to move job approval authority forward. Staff have met with the Department of Professional and Occupational Regulation (DPOR) and plan to make a presentation to the DPOR Board. DCR also has been recertifying District staff who previously had NRCS job approval authority. Review of twenty-one districts has been completed. Eight more are scheduled through the end of June.

Ms. Pennington advised that staff would give a more detailed and updated report at the next Board meeting.

#### **OLD BUSINESS**

There was no old business.

#### **NEW BUSINESS**

Chairman Jamison expressed a concern regarding the FY 2017 Self-Assessment sent to Districts. She noted that the document seemed more extensive than in the past.

Mr. Dowling advised that the document was created and based on the grant deliverables and was designed to be a volunteer self-assessment that allows Districts to evaluate their work that is measured against the deliverables. He noted that it looked considerably different from last year's as the form had been changed from Word to Excel format.

Mr. Street requested that the Subcommittee be provided the list of deliverables and the self-assessment for review and consideration of future products.

#### PUBLIC COMMENT

#### Virginia Association of Soil and Water Conservation Districts

Dr. Tyree reported that the Envirothon was completed the day before. Nineteen teams, competed. All were winners at their respective area competitions. The Ft. Defiance team from the Headwaters SWCD will advance to the national competition.

The Association's quarterly Board meeting will be held on June 20 and 21, 2017. The first day will include training from the Association's Attorney General contact, as well as a review of the operations guide and personnel management guide. VSWCB members are encouraged to attend.

The Association Annual Meeting will be held December 3-5, 2017 at the Portsmouth Renaissance hotel in Portsmouth, Virginia.

#### **<u>COIA/FOIA TRAINING</u>** – Matthew Gooch, Office of the Attorney General

Mr. Gooch presented the annual overview of the Freedom of Information Act (FOIA) and the Conflict of Interest Act (COIA).

Mr. Gooch noted that questions regarding FOIA should be directed to Mr. Fletcher as the DCR FOIA Officer. Questions regarding COIA should be directed to the Office of the Attorney General.

#### **NEXT MEETING**

The need for a September Board meeting is to be determined.

The Board will meet on Wednesday, December 6, 2017 at the Portsmouth Renaissance Hotel, following the Annual Meeting of the Virginia Association of Soil and Water Conservation Districts.

#### ADJOURN

There was no additional business and the meeting adjourned at 2:00 p.m.

Respectfully submitted,

Daphne W. Jamison Chair Clyde E. Cristman DCR Director

#### Virginia Soil and Water Conservation Board May 23, 2017 Page 18

#### Attachment A

#### Department of Conservation and Recreation Dam Safety, Flood Prevention and Protection Assistance Fund 2017 Grant Round Funding Recommendations of Approval to Soil and Water Conservation Board May 23, 2017

Project # Inventory No. Dam Name County Project Type Requested From Fund Reduction Applied Funding Recommendation DSFP-01-17 12703 Diascund Creek Dam New Kent County Geotechnical Analysis for Dam/Spillway Stability 19 650 00 19 650 00 Principle and/or Emergency Spillway and/or Trash Rack Repair/Replacement DSFP-02-17 Prince William County 35,350.00 15303 Lake Montclair Dam 35 350 00 DSFP-03-17 Principle and/or Emergency Spillway and/or Trash Rack Repair/Replacement 00926 Tusculum Dam Amherst County 25,000.00 25,000.00 DSFP-04-17 00907 Lower Izaak Walton Dam Amherst County Dam Break Inundation Zone Analysis, Mapping, and Digitization 6,449.00 6,449.00 DSFP-05-17 2,655.00 2,655.00 00907 Lower Izaak Walton Dam Amherst County Emergency Action Plan Development DSFP-06-17 00932 Upper Izaak Walton Dam Amherst County Dam Break Inundation Zone Analysis, Mapping, and Digitization 6.449.00 6.449.00 DSFP-07-17 00932 Upper Izaak Walton Dam Amherst County Emergency Action Plan Development 2.655.00 2.655.00 DSFP-08-17 17907 Little Lake Arrowhead Dam Stafford County Dam Break Inundation Zone Analysis, Mapping, and Digitization 3,600.00 3,600.00 DSFP-09-17 17907 Little Lake Arrowhead Dam Stafford County Principle and/or Emergency Spillway and/or Trash Rack Repair/Replacement 11,570.00 11,570.00 DSFP-10-17 9.150.00 9.150.00 17908 Lake Arrowhead Dam Stafford County Dam Break Inundation Zone Analysis, Mapping, and Digitization DSFP-11-17 17908 Lake Arrowhead Dam Stafford County Principle and/or Emergency Spillway and/or Trash Rack Repair/Replacement 17.702.00 17.702.00 DSFP-12-17 14383 Lewis and Clark Dam Pittsvlvania County Dam Break Inundation Zone Analysis, Mapping, and Digitization 7.500.00 7.500.00 DSFP-14-17 12,565.00 12,565.00 03702 Roanoke Creek Dam #72A Charlotte County Spillway Capacity Analysis DSFP-15-17 01936 Eagle Eyrie Lake Bedford County Dam Break Inundation Zone Analysis, Mapping, and Digitization 12,090.00 12,090.00 DSFP-16-17 01936 12.090.00 12.090.00 Eagle Evrie Lake Bedford County Emergency Action Plan Development DSFP-17-17 16304 Moore's Creek Dam Rockbridge County Dam Break Inundation Zone Analysis, Mapping, and Digitization 47,800.00 27,800.00 20,000.00 14,250.00 8,750.00 DSFP-18-17 16304 Moore's Creek Dam Rockbridge County Emergency Action Plan Development 5,500.00 DSFP-19-17 5,975.00 3,500.00 16304 Moore's Creek Dam Rockbridge County Spillway Capacity Analysis 2,475.00 DSFP-21-17 01509 South River Dam #6 Augusta County Dam Break Inundation Zone Analysis, Mapping, and Digitization 15,000.00 15,000.00 DSFP-22-17 01514 South River Dam #19 Augusta County Dam Break Inundation Zone Analysis, Mapping, and Digitization 15,000.00 15.000.00 DSFP-23-17 01522 South River Dam #7 Augusta County Dam Break Inundation Zone Analysis, Mapping, and Digitization 15,000.00 15,000.00 DSFP-24-17 05106 Laurel Lake Dam Dickenson County Dam Break Inundation Zone Analysis, Mapping, and Digitization 18,550.00 18,550.00 DSFP-25-17 Laurel Lake Dam Dickenson County 12,550.00 12,550.00 05106 Alternatives Analysis for Spillway Capacity and Stability DSFP-26-17 05106 Laurel Lake Dam Dickenson County Probable Maximum Precipitation Impact Analysis and Certification 500.00 500.00 DSFP-27-17 05106 Laurel Lake Dam Dickenson County Spillway Capacity Analysis 3,400.00 3,400.00 DSFP-28-17 00503 Clifton Forge Dam Alleghany County Principle and/or Emergency Spillway and/or Trash Rack Repair/Replacement 95 000 00 95.000.00 Clifton Forge Dam DSFP-29-17 00503 Alleghany County Geotechnical Analysis for Dam/Spillway Stability 37.500.00 37.500.00 DSFP-30-17 Principle and/or Emergency Spillway and/or Trash Rack Repair/Replacement 01922 Ivv Hill Dam Bedford County 29,496.00 29,496.00 DSFP-31-17 01515 Camp Shenandoah Dam Augusta County Gate Valve Evaluation and Repair; Includes Other Water Elevation Control Mechanisms 12,000.00 1,750.00 10,250.00 DSFP-32-17 03102 Timberlake Dam Campbell County Principle and/or Emergency Spillway and/or Trash Rack Repair/Replacement 7.220.00 7.220.00 DSFP-34-17 06113 Barr Dam Fauquier County Principle and/or Emergency Spillway and/or Trash Rack Repair/Replacement 9 700 00 9 700 00 DSFP-35-17 13505 Hamilton Dam Nottoway County Probable Maximum Precipitation Impact Analysis and Certification 175.00 175.00 DSFP-36-17 13505 Hamilton Dam Nottoway County Dam Break Inundation Zone Analysis, Mapping, and Digitization 1.000.00 1.000.00 DSFP-37-17 09502 Horne's Lake Dam James City County Dam Break Inundation Zone Analysis, Mapping, and Digitization 6,000.00 6.000.00 DSFP-38-17 Franklin County 3,000.00 06706 Jones Dam Spillway Capacity Analysis 3.000.00 Principle and/or Emergency Spillway and/or Trash Rack Repair/Replacement 7.500.00 7.500.00 DSFP-39-17 06706 Jones Dam Franklin County DSFP-40-17 06706 Jones Dam Franklin County Graded Filter Drain and/or Toe Drains/Underdrains 10,000.00 10,000.00 DSFP-41-17 00353 Hollymead Dam Albemarle County Principle and/or Emergency Spillway and/or Trash Rack Repair/Replacement 114,400.00 29,200.00 85,200.00 DSFP-44-17 04906 Pearsall Dam (Old Name:Garrett) Cumberland County Spillway Capacity Analysis 935.71 935.71 DSFP-45-17 04906 Pearsall Dam (Old Name:Garrett) Cumberland County Probable Maximum Precipitation Impact Analysis and Certification 3.664.93 3.664.93 DSFP-46-17 04906 Pearsall Dam (Old Name:Garrett) Cumberland County 7.617.39 7.617.39 Dam Break Inundation Zone Analysis, Mapping, and Digitization DSFP-47-17 04906 Pearsall Dam (Old Name:Garrett) Cumberland County Incremental Damage Analysis for Reduction of Required Spillway Design Flood 1.880.71 1.880.71 DSFP-48-17 04906 Pearsall Dam (Old Name:Garrett) Cumberland County Principle and/or Emergency Spillway and/or Trash Rack Repair/Replacement 12,217.50 12,217.50 DSFP-49-17 06123 Fauguier County Dam Break Inundation Zone Analysis, Mapping, and Digitization 18,000.00 Winslow Dam 18.000.00 DSFP-50-17 06123 Winslow Dam Fauguier County Hazard Classification Analysis and/or ACER TM-11 10,000.00 5,000.00 5,000.00 DSFP-51-17 06123 Winslow Dam Fauguier County Emergency Action Plan Development 3.000.00 3.000.00 DSFP-52-17 Dam Break Inundation Zone Analysis, Mapping, and Digitization 4,700.00 750.00 Not Assigned Glen Lochan Dam Albemarle County 3.950.00 DSFP-53-17 Probable Maximum Precipitation Impact Analysis and Certification 2,250.00 Not Assigned Glen Lochan Dam Albemarle County 2,250.00 DSFP-54-17 Glen Lochan Dam Albemarle County Emergency Action Plan Development 1,100.00 1.100.00 Not Assigned DSFP-55-17 Not Assigned Glen Lochan Dam Albemarle County Hazard Classification Analysis and/or ACER TM-11 1.240.00 1.240.00 DSFP-56-17 05909 Lake Anne Dam Fairfax County Hazard Classification Analysis and/or ACER TM-11 7.295.00 7.295.00 Principle and/or Emergency Spillway and/or Trash Rack Repair/Replacement DSFP-58-17 00310 Smiths Dam Albemarle County 7.833.27 33.27 7.800.00 DSFP-64-17 Albemarle County 3,000.00 3,000.00 00310 Smiths Dam Alternatives Analysis for Spillway Capacity and Stability DSFP-65-17 Lower Norton Reservoir Dam Repair of Erosion or Deterioration of Dam and/or Appurtenant Structures 16,100.00 16,100.00 72001 City of Norton

#### Virginia Soil and Water Conservation Board

# May 23, 2017 Page 19

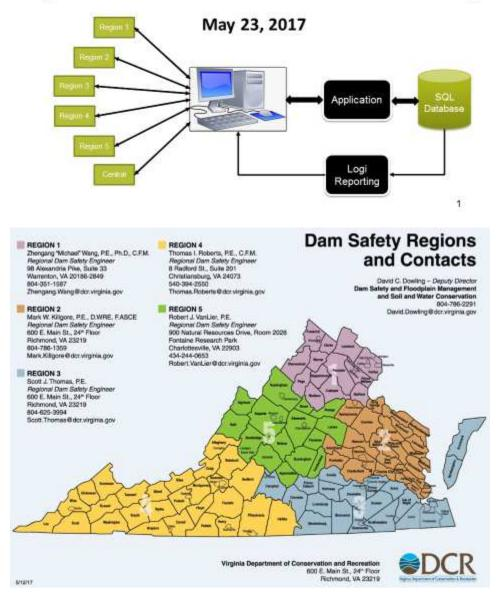
DSFP-66-17	01915	Ramsey Dam	Bedford County	Emergency Action Plan Development	2,375.00	-	2,375.00
DSFP-67-17	01915	Ramsey Dam	Bedford County	Repair of Erosion or Deterioration of Dam and/or Appurtenant Structures	450.00	-	450.00
DSFP-68-17	01915	Ramsey Dam	Bedford County	Spillway Capacity Analysis	2,500.00	-	2,500.00
DSFP-69-17	01915	Ramsey Dam	Bedford County	Principle and/or Emergency Spillway and/or Trash Rack Repair/Replacement	10,000.00	-	10,000.00
DSFP-70-17	05705	Cheatswood Mill Dam	Essex County	Dam Break Inundation Zone Analysis, Mapping, and Digitization	30,000.00	-	30,000.00
DSFP-71-17	09315	Smithfield Lake Dam	Isle of Wight County	Hazard Classification Analysis and/or ACER TM-11	11,990.00	6,990.00	5,000.00
DSFP-72-17	09315	Smithfield Lake Dam	Isle of Wight County	Dam Break Inundation Zone Analysis, Mapping, and Digitization	6,125.00	-	6,125.00
DSFP-73-17	09315	Smithfield Lake Dam	Isle of Wight County	Emergency Action Plan Development	5,290.00	-	5,290.00
DSFP-74-17	12701	Woodhaven Dam	New Kent County	Dam Break Inundation Zone Analysis, Mapping, and Digitization	7,500.00	-	7,500.00
DSFP-75-17	17902	Potomac Creek Dam #1	Stafford County	Alternatives Analysis for Spillway Capacity and Stability	65,000.00	-	65,000.00
DSFP-76-17	17902	Potomac Creek Dam #1	Stafford County	Principle and/or Emergency Spillway and/or Trash Rack Repair/Replacement	135,000.00	-	135,000.00
DSFP-77-17	(blank)	Floodplain Project	Christiansburg	Community Outreach, Information and Educational Programs	75,000.00	-	75,000.00
DSFP-78-17	01906	Springhill Lake Dam	Bedford County	Emergency Action Plan Development	1,180.00	-	1,180.00
DSFP-79-17	01906	Springhill Lake Dam	Bedford County	Gate Valve Evaluation and Repair; Includes Other Water Elevation Control Mechanisms	5,000.00	-	5,000.00
DSFP-80-17	01906	Springhill Lake Dam	Bedford County	Dam Break Inundation Zone Analysis, Mapping, and Digitization	6,065.00	-	6,065.00
DSFP-81-17	01906	Springhill Lake Dam	Bedford County	Principle and/or Emergency Spillway and/or Trash Rack Repair/Replacement	17,000.00	-	17,000.00
DSFP-84-17	19901	Harwood's Mill Dam	York County	Alternatives Analysis for Spillway Capacity and Stability	17,500.00	-	17,500.00
DSFP-85-17	19901	Harwood's Mill Dam	York County	Principle and/or Emergency Spillway and/or Trash Rack Repair/Replacement	65,000.00	-	65,000.00
DSFP-87-17	01915	Ramsey Dam	Bedford County	Dam Break Inundation Zone Analysis, Mapping, and Digitization	7,750.00	-	7,750.00
				Total Approved	1,237,050.51	82,748.27	1,154,302.24

#### ATTACHMENT B

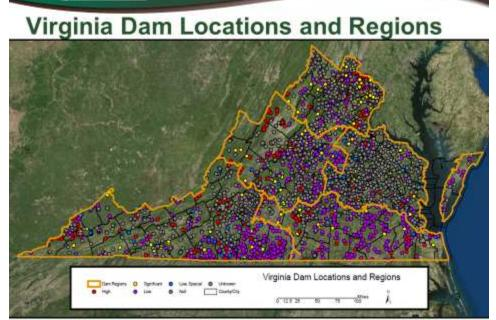


### Virginia Department of Conservation and Recreation: Dam Safety Inventory System

### Virginia Soil and Water Conservation Board Meeting







# 

# Where are we now?

- Citric Server
- Access Database
- · General Data Storage
- No Outputs
- No Spatial Data (Lat/Long)
- No Individual Documents or Attachments
  - Permits
  - Inspections
  - Certificates
  - EAPs
- File Cabinets
- Paper Reports
- Scattered Electronic Files





# DCR

## **Program Challenges**

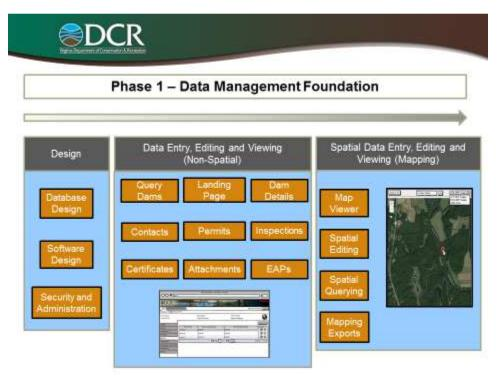
- Too Much Paper!
- Multiple Storage Locations
- Tracking Compliance
- Finding Data
- Sharing Data
- Responding to Emergency Requests





# DCR

	<ul> <li>Digital Files and Attachments</li> </ul>
Program Goals	<ul> <li>Centralized Database</li> </ul>
0	<ul> <li>Simplified Tracking</li> </ul>
	Quickly Find Data
	<ul> <li>Export Reports and Files for Sharing</li> </ul>
	<ul> <li>Public Facing</li> </ul>
	<ul> <li>Quickly Respond to Emergency Requests</li> <li>Application Graduate SQL Database</li> </ul>
Certeral EOG Participanta Public	Logi Reporting 6





### **Record Querying**

Danchime #	Earn Offer Hanes Barrt	Donet here: # Geanth	Den Nigers 4 3	Childharty \$	Regional Engineer B Lowert	Hazaid Claustfication 9 Nam	Dentition # Jourch	Den Type # Sharth
Little Folling River Darb #1			*	Campbell County	Regional Engineer	Significant	1	Earth
Utile Failing River Dam #3			*	campbell county	Reportal Engineer	significant	ž.	6am
Little Failing Alver Diets #3			*	Campbell County	Report Engineer	Significant	1	Earth
Laboret Dare	Landri Dani		3	Campbell Courty	Septeral Grighteet	Syntcent	10	6ath
Booliveal Davi	PHELPS GREEN DAM		3	Campbell Dourty	Reportel Criginier	Ogeficient :	0:	2419
water Mawn Dam	0190385333		2,4	Bellari) CountyCity of Spectors	Segional Engineer	Syntaxi	0	6am
RetrosyDem	Dobyris Barn 90585. Hustingwood Dam		14	Bedford CountyCity of Lynchburg	Reported Crigmont	Significant	î)	2410
	Little Failing Biver Darn 41 Little Failing Biver Darn 42 Little Failing Biver Darn 43 Little Failing Biver Darn 43 Little Failing Biver Darn 40 Biochtmail Darn Walter Maxim Darn	Little Falling River Little Falling River Lam 41 Little Falling River Lam 42 Little Falling River Lam 42 Little Falling River Dam 43 Little Falling River Dam 43 Data Data Data Data Data Data Data Dat	Barrow         Internet         Internet           Line Frading River Dans 41         Langet         Dearch           Little Frading River Dans 43         Little Frading River Dans 43         Little Frading River Dans 43           Little Frading River Dans 43         Little Frading River Dans 43         Little Frading River Dans 43           Loadencod Dans         Lynch Dans         Pretupes Creates Data           Worker Kasern Dans         Dobbitstabilitien Oddats Subtrygood         Dobbitstabilitien           Marrowy Dans         Dobbitstabilitien Subtrygood         Dobbitstabilitien	Little Failing River Lawert         Movem Failware & Easerth         Dame Hagenri & 2           Little Failing River Dam #3         \$         \$           Vollam Mathem Dam         \$         \$           Dodynamic Dam Dam         \$         \$           Vollam Mathem Dam         \$         \$           Dodynamic Dam Dam         \$         \$           Dodynamic Dam Dam         \$         \$           Dodynamic Dam Dam         \$         \$	Linth Frailing River Lamith         Lower Transit         Linth Frailing River Lamith         Linth Frailing River Lamith         Linth Frailing River Lamith         Linth Frailing River Lamith         Result         Second Ye           Linth Frailing River Lamith B         Image: Complete County         8         Campbell County           Linth Frailing River Lamith B         Image: County         8         Campbell County           Linth Frailing River Lamith B         Image: County         8         Campbell County           Linth Frailing River Lamith B         Image: Campbell County         8         Campbell County           Lation cool Damith         Linth Damith         8         Campbell County           Monoveal Davith         Data         3         Campbell County           Booloweil Davith         Data         1.4         Campbell County           Nother Maem Damith         Dobpen Damither         2.4         Bedford County(Chy of Lamither Caunty Chy of Lamither Caunty Chy of	Liter Failing River Law rd         Regional Engineer           Liter Failing River Law rd         Liter Failing River Law rd         Regional Engineer         Regional Engineer         Regional Engineer           Liter Failing River Law rd         Liter Failing River Law rd         Regional Engineer         Regional Engineer         Regional Engineer           Liter Failing River Law rdd         Liter Failing River Law rdd         Regional Engineer         Regional Engineer         Regional Engineer           Law rdd Daw         Lynth Eam         S         Campbel County         Regional Engineer           Law rdd Daw         PhitLPS CREES         S         Campbel County         Regional Engineer           Wohler Meen Bam         Dobyne Bam         Liter Bahr Social Engineer         Reform         Segonal Engineer           Rammer         Dobyne Bam         Scampbel County         Regional Engineer         Regional Engineer           Wohler Meen Bam         Dobyne Bam         S.4         Campbel fort         Regional Engineer	Lint Fragerie         e         Lint Fragerie         Earth Under Trainer         Earth Under Traine	Line Failing River Line Failing River Lan 41         Low Report Failing River Line Failing River Lan 43         Low Report County Line Failing River Line Failing

ione:		Bars Plagery	Querer Norse		0			
0.81		Clean Datasetation	Registed Engineer			-	-	
	Recent Inspe	ections				122		10
[	Inspectant Colar	Overall Carel	E AN ANNUAL	_		R	ecor	d
-	NORM NORM	Saturbulars.	And the second se			D	ashb	oard
	0/5/%	Poor					aom	Joana
-			Client are a restard to same					
try Arless Plans			to that recardly details prope					
ants	_	M & Poge	1 47 M 0 -	Vam	1-3-45			
			28 50					
	Jpcoming In	spections						
	Stopmotors Date V31-10							
	VOUR VDUDI							
11								
			The AN INC.	12				
1		H & Pose	1 AI \$K [0] •	Van	ng 1 - 3 of 3			
14	Jpcoming Ex	nicolions						
F	Oncorners Type	(pirolions	Represent Data	_				
	Persot Certifican		2/27/17					
	Pentil		3/37/8					
	EA <sup>r</sup>		201620		28			
- 11								
1			I as an Intel	14				10
DCR	-there a	Rende		Tapan	uti e d'A	pinta terre ta	the landing t	
THE DEPARTMENT OF CARDING	there is	X (res)		Tapan	U.	Web anne 7	name. [14	
in Department of Carporn and Antonia States			Contraction of the	Tipe		Web/area, 1	nsatter" in	ed.)
terre > next		Ben Ropen Haard Carphiater, Onione	Over late			Web/ame. 7	artaina" ja	
Serve - Annual Constant Serve - Annual Constant Serve - Annual Annual Co Deer Name - Annual Co Deer 10 (2000)		Dan fingen	Over late			distant 1	araatine" ( )a	
Serve - Annual Constant Serve - Annual Constant Serve - Annual Annual Co Deer Name - Annual Co Deer 10 (2000)		Dan fingen	Over late			Walk one, 1	1998 1998	
No Department of Camera The Advanced of the darket > nature Dark former: Advance for Dark (D 10000)		Den Regon Hugari Casek aton: Site ear	Over Rate Regional Express Segural Ex		<u>(1.44</u>	Weisene 1	arama" a	
No Department of Camera Tele Advances of the Same 3 name Dame 40 million Same 3 Same 3 S		Den Regon Hauerl Clevels atter. On ease General Dec Raws	Over late		4 <u>1</u>	Welliame 1	lag standard (	
res Department in Conserve annual 3 danna 3 danna 3 Dann Ruman Antonno Du News 40 million annual annual annual annual annual		Den Regen Huser Clevillators Official General	Over Rate Regional Express Segural Ex		40	Websene 1	1998 1999	
es Desertine in Concern es biometricales dans 3 escot dans 3 escot dans 10 escot postar accelunt accelunt dans 2 escot dans 10 escot		Den Regon Hauerl Clevels atter. On ease General Dec Raws	Over Tame Regional Express Regional Ex Addated, Calling Dath Reading Tamin Plant			Webleme 1	, 110 119	
Constraint in Constraint     Accurate in Marca     Accurate i		Den Regon Hazari Classification Official General Data Raine Other Data Katwa Hazari Chaselication	Over Nata Report Express Pagent Ex Adams Care Dan Nation Fren Part Deteran		N <sub>2</sub>	Welliame, 1	ar faith a "	
Convertient in Convertient     Account of Convertient		Den Regen Huard Careek and College General Den Rame Sther Dan Karee	Over Tame Regional Express Regional Ex Addated, Calling Dath Reading Tamin Plant		N <sub>2</sub>	Weiline, 1	ing shadowed" - see	
Convertient in Convertient     Account of Convertient		Den Regon Hazari Classification Official General Data Raine Other Data Katwa Hazari Chaselication	Over Nata Report Express Pagent Ex Adams Care Dan Nation Fren Part Deteran		<u></u>	With some "	artena.	
es Descrimente de Canagera es la Antonio de Canagera dans 3 estava dans 3 estava dans 4 estava dans 1 estava estava estava estava estava estava estava estava estava estava estava estava estava estava estava estava estava estava estava estava estava estava estava estava estava estava estava estava estava estava estava estava estava estava estava estava estava estava estava estava estava estava estava estava estava estava estava estava estava estava estava estava estava estava estava estava estava estava estava estava estava estava estava estava estava estava estava estava estava estava estava estava estava estava estava estava estava estava estava estava estava estava estava estava estava estava estava estava estava estava estava estava estava estava estava estava estava estava estava estava estava estava estava estava estava estava estava estava estava estava estava estava estava estava estava estava estava estava estava estava estava estava estava estava estava estava estava estava estava estava estava estava estava estava estava estava estava estava estava estava estava estava estava estava estava estava estava estava estava estava estava estava estava estava estava estava estava estava estava estava estava estava estava estava estava estava estava estava estava estava estava estava estava estava estava estava estava estava estava estava estava estava estava estava estava estava estava estava estava estava estava estava estava estava estava estava estava estava estava estava estava estava estava estava estava estava estava estava estava estava estava estava estava estava estava estava estava estava estava estava estava estava estava estava estava estava estava estava estava estava estava estava estava estava estava estava estava estava estava estava estava estava est		Den Regon Hauer Classification: Orienteer General Den Rame Hazard Cassification Hazard Cassification	Over Nata Report Express Pagent Ex Adams Care Dan Nation Fren Part Deteran			With some "	ateria.	
es Descrimente de Casagene es la Antonin de Casagene Estra 3 marca Dere Harese Actuare de Deres Harese Actuares de		Den Regon Hauer Classification: Orienteer General Den Rame Hazard Cassification Hazard Cassification	Over Nata Report Express Pagent Ex Adams Care Dan Nation Fren Part Deteran			Websene 1	atriana. Ta	
es Descrimente de Casagera es La construit de la casagera dans a 3 marca dans a 3 marca da		Den Region Hauert Canadication: Official General Dan Name Office Dan Name Histori Canadication Date State • Date State • Date State • Date State •	Overs Notes Regional Express Propund Ex Advante Coany Dany Nations Fairly Plant Distance Small (12-1000 as 1, 6-10)		Level of Impo		ALPHING. TH	
es Descrimente de Casagera es La construit de la casagera dans a 3 marca dans a 3 marca da		Den Regon Hauer Classification Official Den Rame • Den Rame • Den Ses • Den Ses • Den Ses • Den Ses •	Over Reta Report Express Report Ex Report Express Report Ex Retains Care Express Report Ex Retains Terry Part Statist Terry Part Statist Terry Part Statist Terry Part Statist Terry Part Was Offic		Level of Intege	maxe •		
All Proceedings of Concerner of Concerne of Concerner of Concerner of Concerner of Concerner of Concerne		Den Regon Hauer Classification Official Den Rame • Den Rame • Den Ses • Den Ses • Den Ses • Den Ses •	Over Tarte Report Express Report Ex Advance Care Express Report Ex Advance Care Express Report Ex Advance Care Express Report Ex Summittee Summittee Summittee					
Constrained in Conservation     Account of Conservation     Conservat		Den Ragon Huard Canada and Anna General Den Rame * Other Dan Kane Hapiel Canada and Der Sign * Der Sign * Der Sign *	Over Tarte Regional Express Regions & Advance Opey Dary Habite Farm Paret Determin Small (Cl-COD as ± , C-D) U Vas O Re Parets Surmation + Ad Denson France		Lawl slittpr [Caray]			
Constrained in Conservation     Account of Conservation     Conservat	aha Daw	Den Regon Hauer Classification Official Den Rame • Den Rame • Den Ses • Den Ses • Den Ses • Den Ses •	Over Tarte Report Express Report Ex Advance Care Express Report Ex Advance Care Express Report Ex Advance Care Express Report Ex Summittee Summittee Summittee		Level of Intege			
Constrained in Conservation     Account of Conservation     Conservat	aha Daw	Den Ragon Huard Canada and Anna General Den Rame * Other Dan Kane Hapiel Canada and Der Sign * Der Sign * Der Sign *	Over Tarte Regional Express Regions & Advance Opey Dary Habite Farm Paret Determin Small (Cl-COD as ± , C-D) U Vas O Re Parets Surmation + Ad Denson France		Lawl slittpr [Caray]	11255 * 3		
In Department of Carports	aha Daw	Den Ragon Huard Canada and Anna General Den Rame * Other Dan Kane Hapiel Canada and Der Sign * Der Sign * Der Sign *	Overer Name Regional Express Program (Ex- Regional Express Program (Ex- Nations Carry Dary Hattins Furry Print) Determin Senalt (CS-1000 at ±, 0-40) Determin Senalt (CS-1000 at ±, 0-40) Determin S		Level of hope Forms	11255 * 3		
Al Department in Concern Annuel Annuel A	aha Daw	Den Tropo Hauer Clevelic atter: Orienee General Den Trove • Hatele Clevelic atter • Hatele Clevelic atter • Der Som • Der Som • Der Som • Der Tropo •	Overer Nation Regional Express Program ( Ex- Regional Express Program ( Ex- Regional Express Program ( Ex- Regional Express Program ( Ex- Program ( Ex- Program ( Express)) Summittering Add Transmittering Add Transmittering		Level of hope Forms	11255 * 3		
Al Department in Concern Annuel Annuel A	aha Daw	Den Ragon Huard Canada and Anna General Den Rame * Other Dan Kane Hapiel Canada and Der Sign * Der Sign * Der Sign *	Overer Name Regional Express Program (Ex- Regional Express Program (Ex- Nations Carry Darn Hattins Furn Print) Determin Senalt (CS-1000 at ±, 0-40) Determin Senalt (CS-1000 at ±, 0-40) Determin Se		Level of hope Forms	11255 * 3		
Al Department in Concern Annuel Annuel A	aha Daw	Den Ragon Haunt Consolitation: Otherwoo General Den Rame * Other Dan Kanse Haunt Consolitation * Dan State * Dan State * Dan State * Dan State * Dan Types *	Overer Name Regional Express Program (Ex- Regional Express Program (Ex- Nations Carry Darn Hattins Furn Print) Determin Senalt (CS-1000 at ±, 0-40) Determin Senalt (CS-1000 at ±, 0-40) Determin Se		Level of hope Forms	11255 * 3		
Al Department in Concern Annuel Annuel A	aha Daw	Den Tropo Hauer Clevelic atter: Orienee General Den Trove • Hatele Clevelic atter • Hatele Clevelic atter • Der Som • Der Som • Der Som • Der Tropo •	Overer Name Regional Express Program (Ex- Regional Express Program (Ex- Nations Carry Darn Hattins Furn Print) Determin Senalt (CS-1000 at ±, 0-40) Determin Senalt (CS-1000 at ±, 0-40) Determin Se		Level of hope Forms	11255 * 3		11

Dane Administration My Account			Weburter, "evaluation") (input
• > Darra > 01725			
Dies Name. Mathe Jeffenim Rebetum Bezih Dan Dies ID: 00026	Dam Region Hazarit Classification: Significant	Owner Name Regard Engineer: Regional Engineer	
General	Technical Basics		
Regulation	Length (Feilt)	0	
Watersheid	Normal Post Anna (Acres)	1.52	
Technical Basics	Namual Post Capacity (Accellent)	1.4	
Tablecal Hydrology J	Normal Post Decator (Feel)	.441	
Hydraules	Normal Fool Height (Feet)	25.5	
Technical Utria have	Top Capacity (Acre-Feet)	29.4	
Ten have at Hardware	Top Envation (Foot)	451.1	
Damacia	Top. Height (Feet)	36	
Clarge G.	Top Burface Area (Acres)	3.28	
Intpactory	Maximum Discharge (CPB)		
Petrice	Pythautic Height (Feet)		
Centralize	Structural People (Feet)		
Emergence Atlant Plana		THE .	



### Dam Data Entry, Editing, and Viewing - Contacts

Date Advisionation	My Account					Welcome, "wysaethol" Lopid
* > Darra > 00024 > Cort	acta					
Dan Name Matha Jy Banh Dan Dan ID: 00025	Renam Reikelton	Dam Report Hozard Clar	n 16822801 Signifaan	Ovrier Name Regional Engineer: Reg	ind Ergineer	
General						Add Contai
Translation I						Note: Right stick to view acts
military -	Contact T	104 B	Eordart Name 8	Recall &	Phone Namber 0	Pretary &
Vestannet	Owler		Juhrbae	fake@fake.com	\$55-585-6658(0ffire)	385
and the second sec	Owner Professes	nal Englishet	TertFerson	fake@email.com	255-555-5555(Misis)e()	710
Textencel Research	Done Represent	an Est	Janaboa	emailgenation	355-555-5555(Mub/W)	no
Sectional Hydrology 2				14 -44 🚺 44 -41	00.*	
M-BARR.						
Technical Directory						
Terres a triarbre						
Texture of Spillway						

	HAT VIET	ALC: NO.		Welcons, "www.abrol" (2004)
Date Administration My Account				inecour strends rates
> Dans > IIIIII > Contacts > Jane Toe				
Dare Name: Mathie Jefferson Rotemics Baset Dare Dare (D. 00026	Dam Region Historic Classification: Significant	Ovriet Name Regional Engineer: Rage	nal Engineer	
Consent	First Name	Jare		
Register	Last Name	Due		
Www.hell	Organization			
Teachers at Barriers	Antroid	760		
Technical Photosopy 7	Privary Contact	Mo		
Hydraulia.	Contact Type	Owner Representative		
Feature of Structure	Owner Type			
Two horse of Equilitation	NA PE License Number			
Carles .	Emails	Ernal Admeis onal@enal.com	Primary Yos	
(spectors)	Addresses	Address(es)	Persary	
Paints		123 Foke 98 Richmond, VA 23218	Yes	
Certificates	Phase	Phone Mumber(s) 655 555 5555 (Mobile)	Pismary Yos	
Emergency Access Plans	200227 123	006-106-0077 (Horve)	he.	
Allactoreris	Federal Involvement Owner	Not Applicable		



### Inspections

Dave Amontotos	M/ Aut ====				Welcome, 'wraidrint' Lagent :
Durs > Durs > 00110					
Dan Name Matta Jul Baski Dani Dan ID (0005)		e Rogion ant Classification: Significant	Duriet Name. Regional Engineer: Region	al Engineer	
Genné					Add Inspection
China Street of Contract of Co					Note Right slick to slow acto
	mpectan Data		Inspection Type #	organization \$	Hopodor hame #
Watersteel	05-01-3515	Satisfactory	Owner	("Inder Dice)	Jate Dile.
Tax Print of Streems	09-02-2018	tatisfactory	Ergneer	(John Doe)	John Doe
OWNERS IN TRACES	05/01/2017	Amantofactory	Owner	Ciofini Boeli	Jane Doe
Tachine at Phylosings 1. Hydraeth a			ar an 🚺 m a 🔤	•/)	
Technical Ministers					
Technylal Sylling					
Great					

nspections		
Intake Structure	Yes	
Deterioration of concrete?		
Exposure of rebar reinforcement?	No	
s there a need to repair or replace the trash rack?	No	dam it dam it dam it dam it
Any problems with debris?	Yes	A
Comments: Intake is com	pletely clogged. Dam can not drain.	
Was the drawdown valve operated?	No	dam it dam it dam it dam it

16

Dans: Administration	My Amare				Welcone, "weadmint" Leaper
•> Dares > 00028					
Elan Nane Matha Jeh Basin Dan Dan ID 10026		ni Report gant Classification: Significant	Owner Native Regional Engineer: Region	al Express	
Detama					Add Perint
Registered					faster Right child to view action
Production of the local division of the loca	Bata \$	Perild Type 2	Approvalibute ¢	Explation Date: \$	issued by #
WeitersFeiel	Approved	Compaction Permit	15-01-2015	8428-2217	
Texture of Balance	Approval	Alteration Permit	05474-0017	05-01-2018	
Distance in paper 1			(H = 🚺 = H 10	1	
Tazhika at Hydrologo I Hydraulico					
Tel Incal Structure					
Technical Spillery					
Cliediciti					

Permits

ermits						
rmit Details						
State.	Approved		34			
Percit Type .	Aleration Permit					
Perset Approval Date	2017-06-01					
Permit Expection Date	2010-05-01			And and a second se	-	the second se
Permit Expection Date	5492047				-	distant -
					and a	all p
Data intered		ty to meet				
Data antered Issued By Proposed	5-192017	ty to meet				
Date entered Issued B: Proposed Construction/Alteration +	51172017 Increase speway capaci new (940) viaestarda	ty to meet				
Data intered Issued By Proposed Construction/Allocation • Designed By	5119207 Increase spilway capaci new <u>Man</u> elandarda Jahn Coe		•			
Date ontered Instant Ps: Proposed Designed Ps: Designed Ps: Constructed Ps	SHR2017 Increase splway capaci new ( <u>NAC</u> silentants Juliu Case Jane One		•			

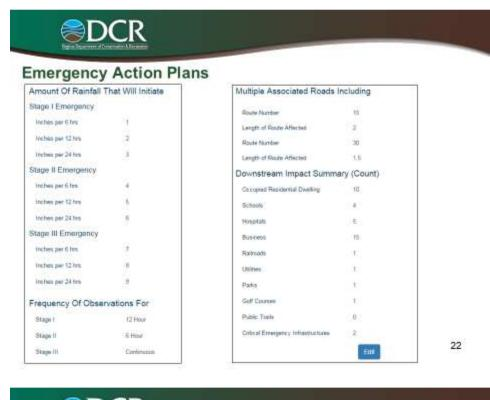
Dans Attendation	We deciment				
# > Cano > 0002s					
Dan Name Martha Jet Bare Dan Dan ID: 00026		n Report zant Danofication Significant	Owner Name Regional Engineer, Region	al Engreen	
Derensi					Add Certificate
Repútation		1/11/20121			hate Right alich to view action
	Status d	Certificate Type @	doproval Date: \$	Diffecture Date: #	Repletion Gele &
Wittenstant	Approvell	Regular Operation and Maintenance Certificate	05-01-2015	04-01-2015	04-28-2017
Tageners at Daniers	Development	Conditional Gertificate	-05-01-0017	45-01-2017	55-01-2018
Tel Traca Placheners I					
Hydraulics Technical Thrustien					
Technic # Stylinsty					
Digitize 14					
httpps://tuba					

Certificates

Certificates		
Hazard Designation		
Is the hazard classification for the impounding structure appropriate?	false	
Additional Comments	New development has increased hazard class to "High"	
Is additional work needed to make appropriate hazard designation?	true	
Description of any needed additional work	Spillway design needs to be increased to meet new hazard classification.	

Dare Administration	My Account						Welcone, "wosadner"	Lagera
Diaris > 00028								
Dam Name Worths Jelf Basin Dan Dam 10, 00926	erson Referficer	Dan Regim Hazart Classifi	ution Egyment		Owner Name Regional Engineer	Report Engineer		
Genelal							A	dd EAP
Fergulated							Note: Fight shick to re-	er attan
	18	inter #	100	artipe #	11 July 1	Approvat Date: 8	Expiration Date: 4	
(Latershed)	Approved		KAP			01-2017	87-03-2019	
Industry Press					(H. 🚹 (H.))	< (ij.•)		
Serford Dieses Inford History   Inford States Serford States Serford States Serford States Serford States								

**Emergency Action Plans** 

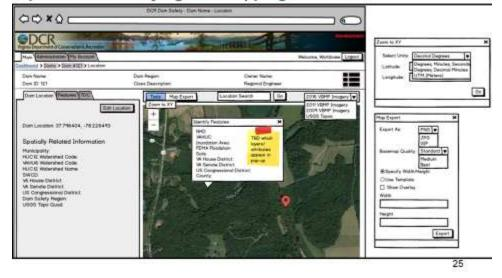




lates Amonytation	My Addmint					Welturie, "v	risadmin" Ligar
Darra > 00028							
Dan Name, Harthe Johnson Bester Dans Dans 10: 00008	an Referation	Con Region Hazant Clevefication: 5		er Navier orsal Engewert Di	eparat Engineer		
Deneral .	Add files	all der et all	Concision in				
Separated	Proview	File Name	Attachment Norve	File Size	Attactoment Type	Document Dety	
(lateratival)		Basting	test.	0.01 MB	Missislarioosa		Bitterene
leibne af Basera	100	DCMbaga pg	head .	0.01 MB	Macalamat		Enteres.
hectmical Hydrology A Sydnesica		Presentation ( part	test	8.02.409	Ministerious		E Gamman.
fee hand at films have	(e) (	Presentation1 prog	text	0.10 MB	Masalaroost		Brenner
where at Spitning		Presentations ( para	best (	6.11 MB	Necelarity.		B recent.
laina ta		Presentation 220	test	0.01 MĐ	Maintareout.		#Renau
weaths .	<b>F</b>	Test Hardware	head	9.01 MB	Haustanan		E Corners.
Settification							
mergency Action Plans	Notes						



### Spatial Data Querying and Mapping Interface





**Core Spatial Data Example** 

Leatherwood Creek Dam #5 - Dam Point and Waterbody



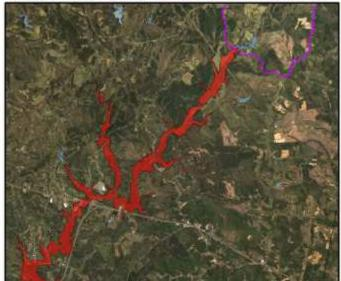
26



REVISED: 6/5/2017 10:54:31 AM



Leatherwood Creek Dam #5 - Inundation Zones



28





Homes at Risk

Development and Businesses at Risk







### Virginia Department of Conservation and Recreation

James Martin, Conservation Data Specialist 600 East Main Street Richmond, VA 23219

James.Martin@dcr.virginia.gov

804-786-2291

